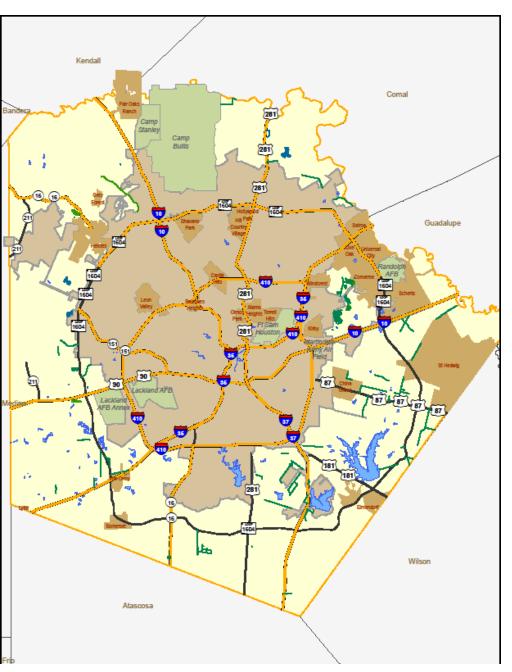




Pavement Preservation Program

Tony Vasquez - Operations Manager





#### **Bexar County Demographics**

- Population of 1.7+ million
- 1,239 square miles
- BCPW Serves Unincorporated Areas





#### Assets

- Over 1,200 Center Line Miles
- Over 2,700 Lane Miles
- 151 Bridges
- 26,793 Signs
- Distributed over Rural & Urban Areas





### History

2005 - PASER System (Univ. of Wisconsin)

2007 – Asset Management System



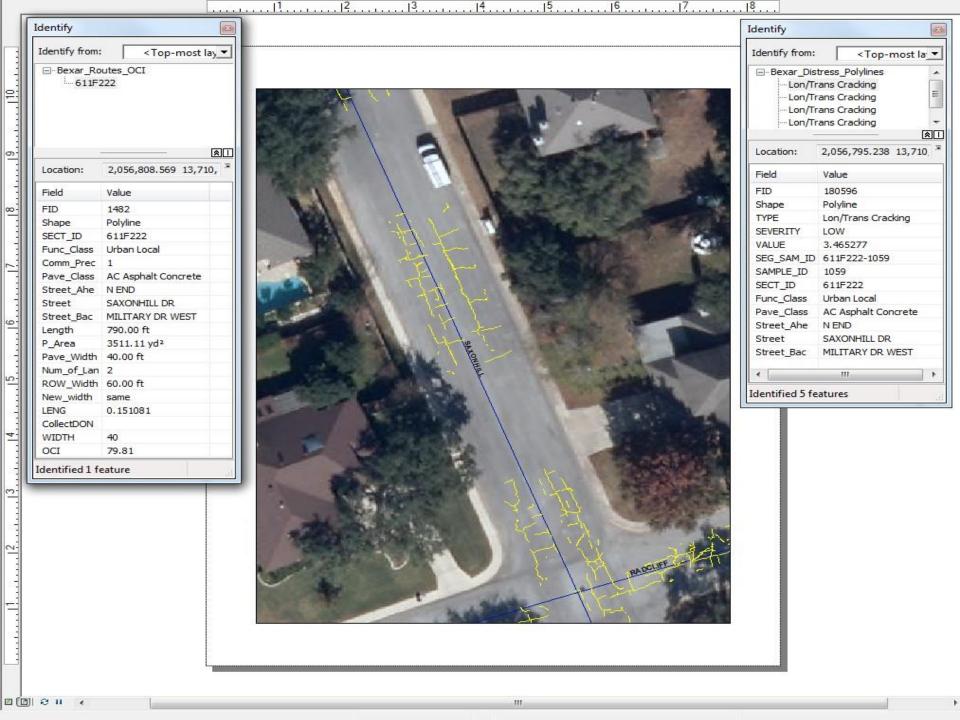


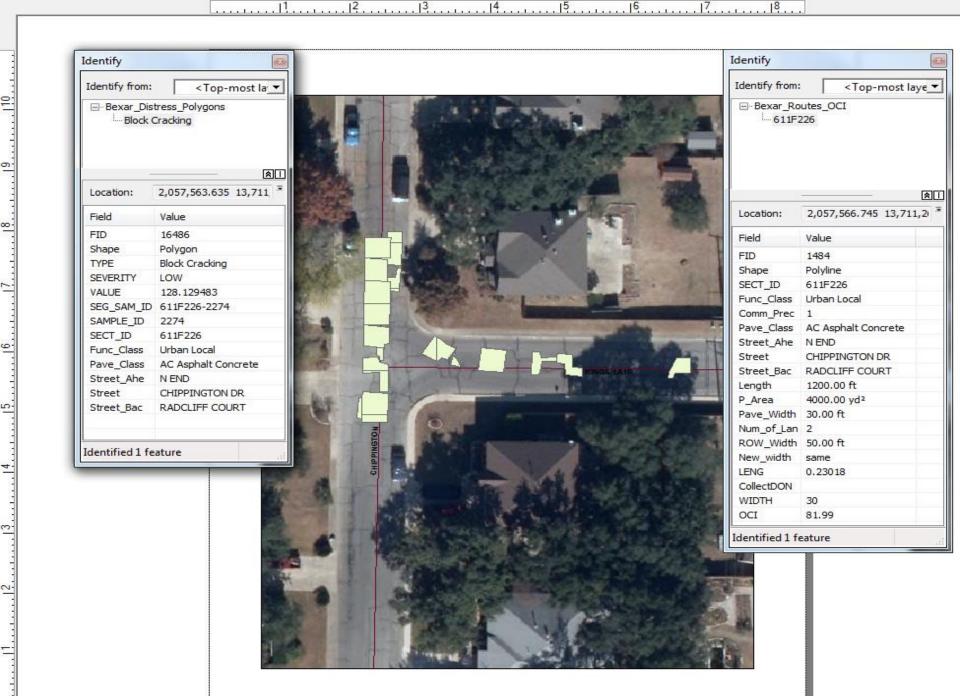
- Pavement Data Collection OCI
  - Cracking Index
  - Rutting Index
  - Ride Index
- Distress Shape Files
  - Long/Trans Cracking Linear Distress
  - Alligator/Block Cracking Polygon Distress
  - Potholes Point Distress

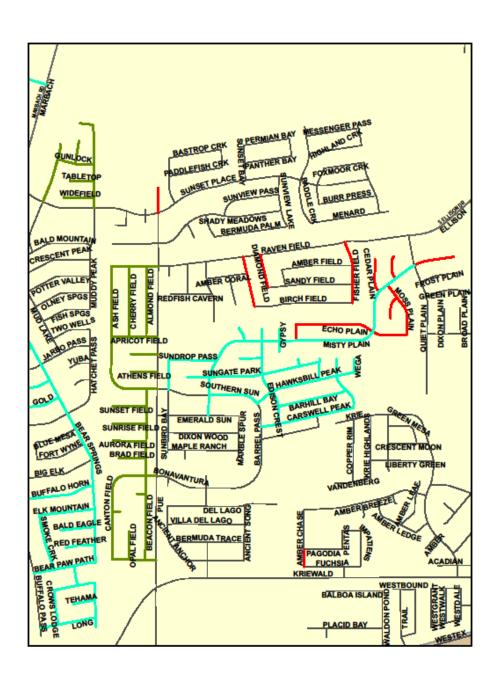




- Pavement View
  - Network OCI 2012 90.45
    - 90% In House
      - » Chip Seal
      - » Fog Seal
      - » Full Depth Reclamation
    - 10% Contractor Services
      - » Rejuvenation
      - » Fog Seal
      - » Overlays













- Program Variables
  - Budget
  - Decision Matrix
  - Final Selection





What Makes BC's Pavement Preservation Program?





# What Makes BC's Pavement Preservation Program?

Philosophy





# What Makes BC's Pavement Preservation Program?

Philosophy \* Inclusiveness





# What Makes BC's Pavement Preservation Program?

Philosophy \* Inclusiveness \* Information





## What Makes BC's Pavement Preservation Program?

Philosophy \* Inclusiveness \* Information


Vendor Relationships





### **Closing Comments**

Q&A





#### Thank You

Tony Vasquez - Operations Manager

avasquez@bexar.org